TIMBERNECK FARM Gloucester County, Virginia November 2018 DESIGN DEVELOPMENT

Timberneck Farm | Design Development | November 2018

differ i fan e at fe



A De

Station -

and the boundary

weightight the

the states ?-

Nelson Byrd Woltz Landscape Architects

NA S

PHASE 1



Junio Kratha

a of all hits many 1 state

page 4



Nelson Byrd Woltz Landscape Architects

CAR TOP BOAT LAUNCH Schematic & Design Development Plans



Key Plan






Nelson Byrd Woltz Landscape Architects

CAR TOP BOAT LAUNCH Archaeological Work










Nelson Byrd Woltz Landscape Architects

CAR TOP BOAT LAUNCH Construction Document Plan



INTERPRETIVE PLAZA | Schematic Design Plan

- 1. Picnic shelters (2) with shared restroom
- 2. Multi-purpose Open-Air Education Pavilion
- 3. Outdoor Classroom (Grass Slope)
- 4. Restroom
- 5. Accessible Entry Plaza: pervious concrete pavers
- 6. Crushed oyster shell path
 7. Asphalt Parking Lot
- 8. Lower Terrace Algonquian Subsistence Plot Rotation
- 9. Upland Deciduous Forest
- 10. Visitor Access Road
- 11. Existing Cemetery
- 12. ADA path surrounding outdoor classroom
- 13. Plaza benches



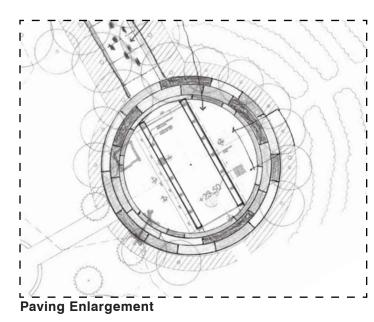
Key Plan



Nelson Byrd Woltz Landscape Architects

INTERPRETIVE PLAZA Design Development Plan

- Picnic shelters (2) with shared restroom
 Multi-purpose Open-Air Education Pavilion
- 3. Overlook (Orientation Point)
- 4. Restroom
- 5. Accessible Entry Plaza
- 6. Vehicular Drop-off
- 7. Asphalt Parking Lot
- 8. Three Sisters Demonstration Garden
- 9. Upland Deciduous Forest
- 10. Visitor Access Road
- 11. Existing Cemetery
- 12. ADA path
- 13. Allee and Promenade to Educational Pavilion
- 14. Lawn Area
- 15. Picnic Tables and Grills
- 16. Bioretention
- 17. Outdoor Classroom
- 18. Concentric Circle Posts





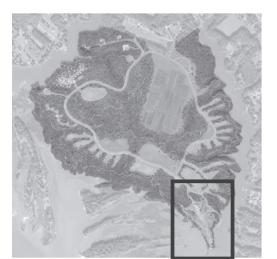
Key Plan



Nelson Byrd Woltz Landscape Architects

INTERPRETIVE PENINSULA Design Development Overall Plan

- 1. Picnic shelters (2)
- 2. Multi-purpose Open-Air Education Pavilion
- 3. Shared Restroom
- 4. Mown Paths
- 5. Existing Farmhouse: Colonial Period Agriculture
- Boat Slip Entrance Path
 Three Sisters Demonstration Garden
- 8. Overlook/Orientation Point
- 9. Boardwalk Overlook
- 10. Outdoor Classroom: Land Management
 11. ADA Accessible Paths
- 12. Visitor Parking
- 13. Overflow or Staff Parking
- 14. Existing Boat Slips
- 15. Timberneck Creek
- 16. Catlett Islands
- 17. Existing Cemetery
- 18. Seating Area under Existing Red Cedars



Key Plan



STRUCTURES Aerial



Aerial view looking down peninsula

STRUCTURES Ancillary Structures



Picnic shelter and overflow lawn view



View from parking and entry of restroom




Picnic Shelter view, layered wire screens provide privacy from entry plaza & direct views out to landscape while maintaining air flow











View from entry plaza towards open air education pavilion

View from overlook to open facade



09:00 AM

Spring Equinox



Winter Solstice

Fall Equinox

11:00 AM

Spring Equinox



Winter Solstice

Fall Equinox

01:00 PM

Spring Equinox



Winter Solstice

Fall Equinox





03:00 PM

Spring Equinox



Winter Solstice

Fall Equinox







The unique framing of the Open-Air Education Pavilion alludes to two saplings bent to create a structural frame, the method of construction used by Virgin-ia Algonquians for many of their structures. The asymmetrical and peeling facade allows for air to flow through the pavilion.



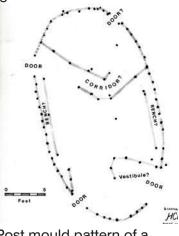


Reconstruction of a longhouse, showing ovoid form produced by the bent saplings and woven mat cladding



Initial sketch section study

Reconstruction of a longhouse, showing sapling framing



Post mould pattern of a longhouse at Paspahegh

INTERPRETIVE THEMES

Overarching Theme: The Algonquian Landscape of Tsenacommacah

Sub-themes:

1. The Algonquian Landscape

- Site Orientation
- Contextualizing the Powhattan Federation Temporally/Physically
- Map of Virginia
- Conjuration diagram

2. History and Community

- 17,000 years of Native history in the Region
- Patawomeke origin story giants, deer, a great hare how this place came into being
- Changing Settlement and Subsistence Patterns

3. Managing a Dynamic Landscape

- Native transformation of landscape (clearing, burning, harvesting)
- Harvesting the Chesapeake in a sustainable way
- Climate history and changes to the Chesapeake estuary

4. Placemaking and Mobility

- Creation of riverine towns circa AD 1200
- Algonquian place names and a riverine frame of reference
- Annual cycle and seasonal movement across the landscape

5. Authority and Ceremony

- Powhatan chiefdom as a political, ceremonial, and economic entity
- Political landscape of powerful town with Weroances and others lacking
- Werowocomoco as a central seat of power
- Werowocomoco as a place of political power / religious authority

6. Colonialism and Persistence

- Early European arrivals in the Chesapeake, 1571 1607
- Three Powhatan/Anglo Wars
- History of Native land loss in Virginia separation from Native places
- Virginia Indian communities and reservations today
- Reassertion of Native sovereignty
- Native sovereignty in the modern era

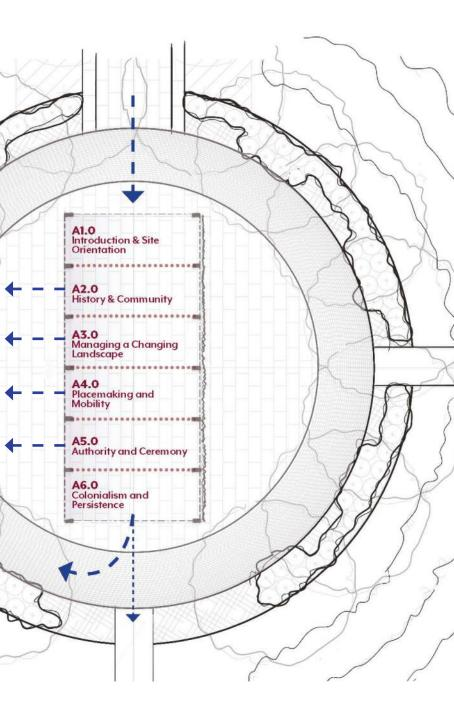
4

Site Orientation

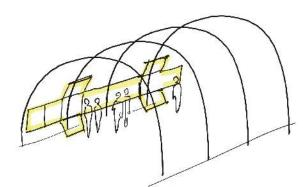
l

4

B1.0



INTERPRETIVE | Pavilion

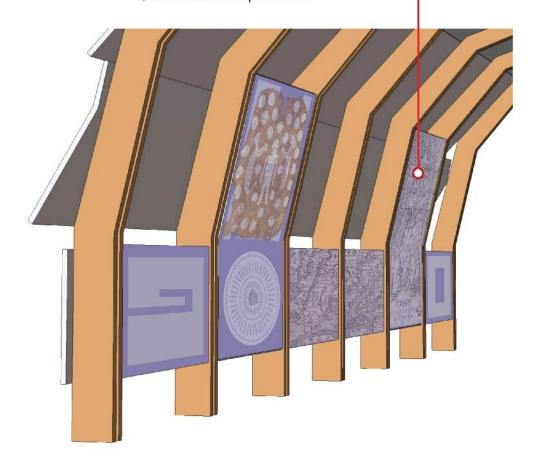


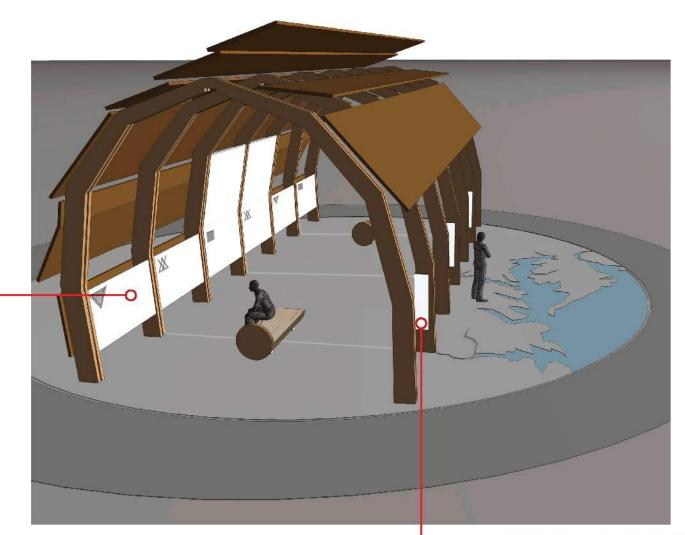
The Interpretive Center will support the most dense amount of content. This is where the visitor's orientation to the site and an understanding of its cultural and historic significance will be primarily shared.

Primary Interpretive Graphics

Content is divided into six interpretive themes:

A) Site orientation
B) History and Community
C) Managing a changing landscape
D) Placemaking and Mobility
E) Authority and ceremony
F) Colonialism and persistence

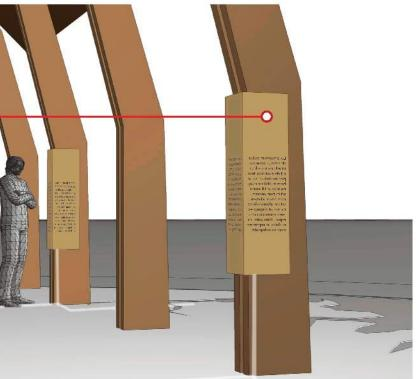




Graphic Cuffs


Three sided graphic made of copper or wood fit over existing structural elements. These may serve to support primary or secondary information.






Quatrefoil Associates

INTERPRETIVE | Pavilion Ground









Nelson Byrd Woltz Landscape Architects

INTERPRETIVE | Pavilion Ground Map

As a way for visitors to gain an understanding of the site's connection to the broader region as well as an orientation to their place in it, a large map can occupy the ground with associated graphic content etched into it.






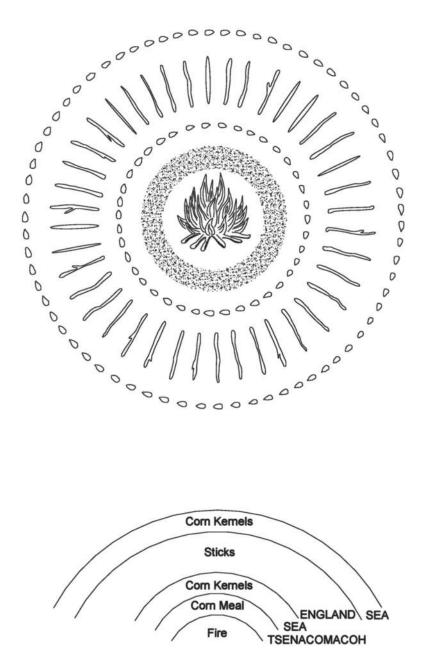
Nelson Byrd Woltz Landscape Architects

INTERPRETIVE Pavilion Ground Map






INTERPRETIVE | Pavilion Ground



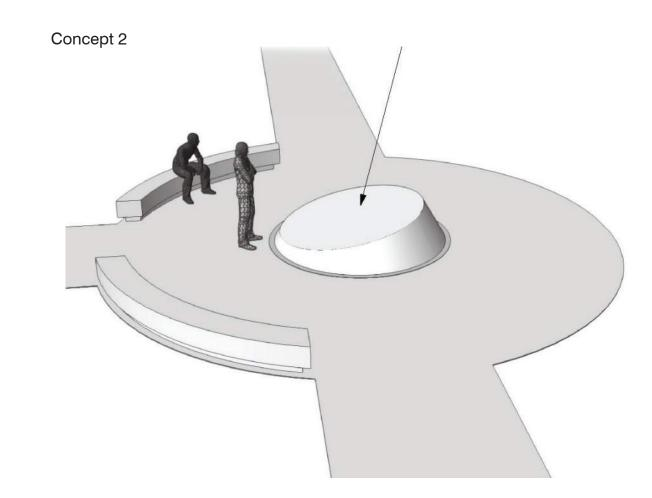


INTERPRETIVE Promontory

Concept 1






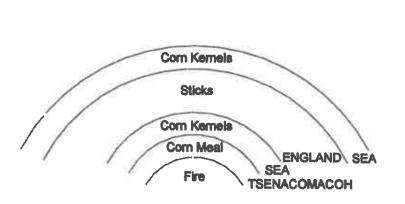




Nelson Byrd Woltz Landscape Architects

INTERPRETIVE Concentric Circles in Algonquian Culture



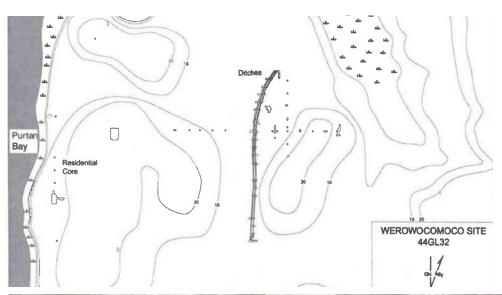


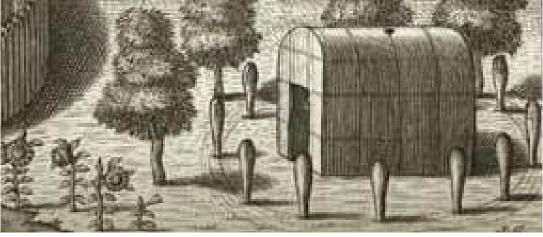
Powhatan "conjuration" circle





Watercolors by John White





Quioccosans, one of many centers of influence, were located outside of towns, sometimes beyond town palisades or trenchlines




Powhatan's Mantle

INTERPRETIVE Concept 1 Concentric Circles





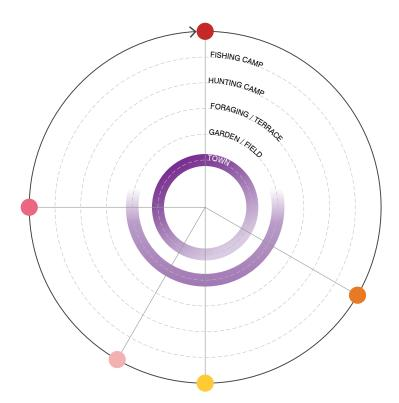


INTERPRETIVE Concept 1 Concentric Circles



Nelson Byrd Woltz Landscape Architects

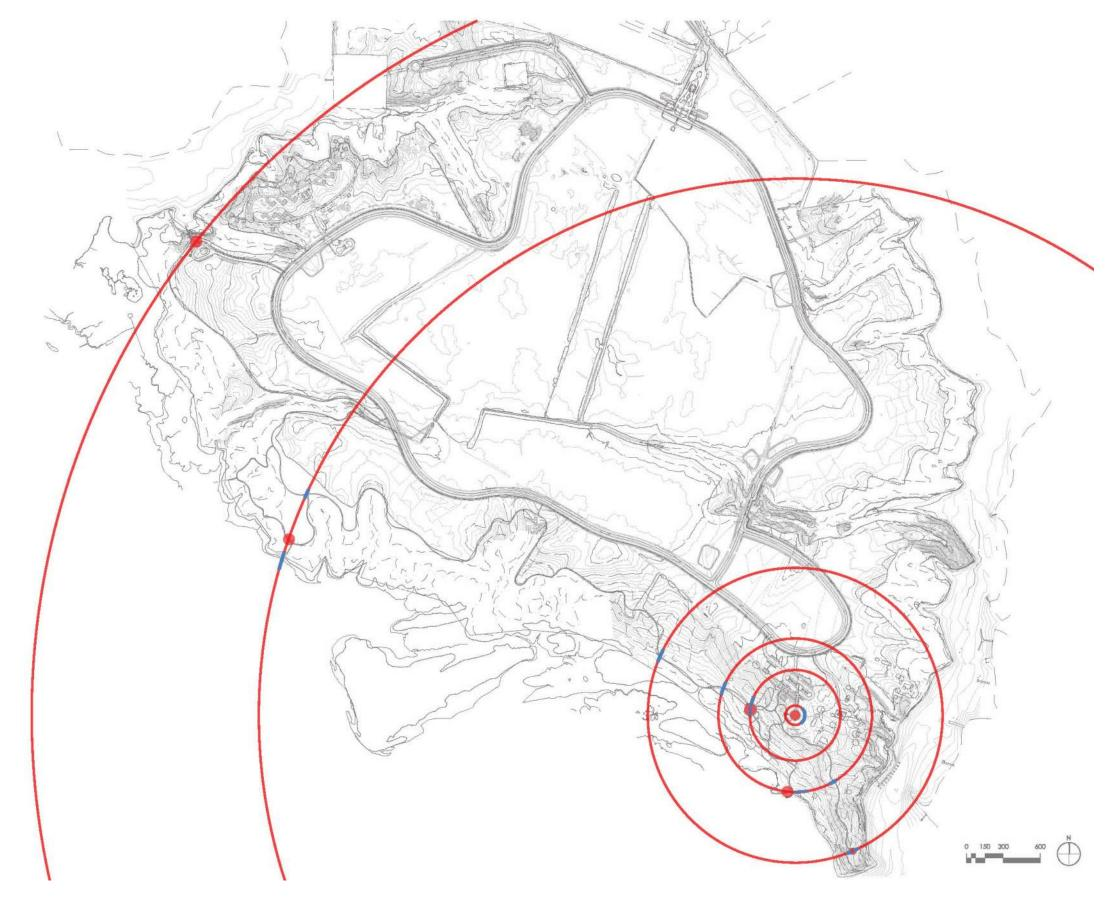
INTERPRETIVE Concept 2 Concentric Circles



The subsistence cycle relates to the inside/ outside relationship expressed by a circle

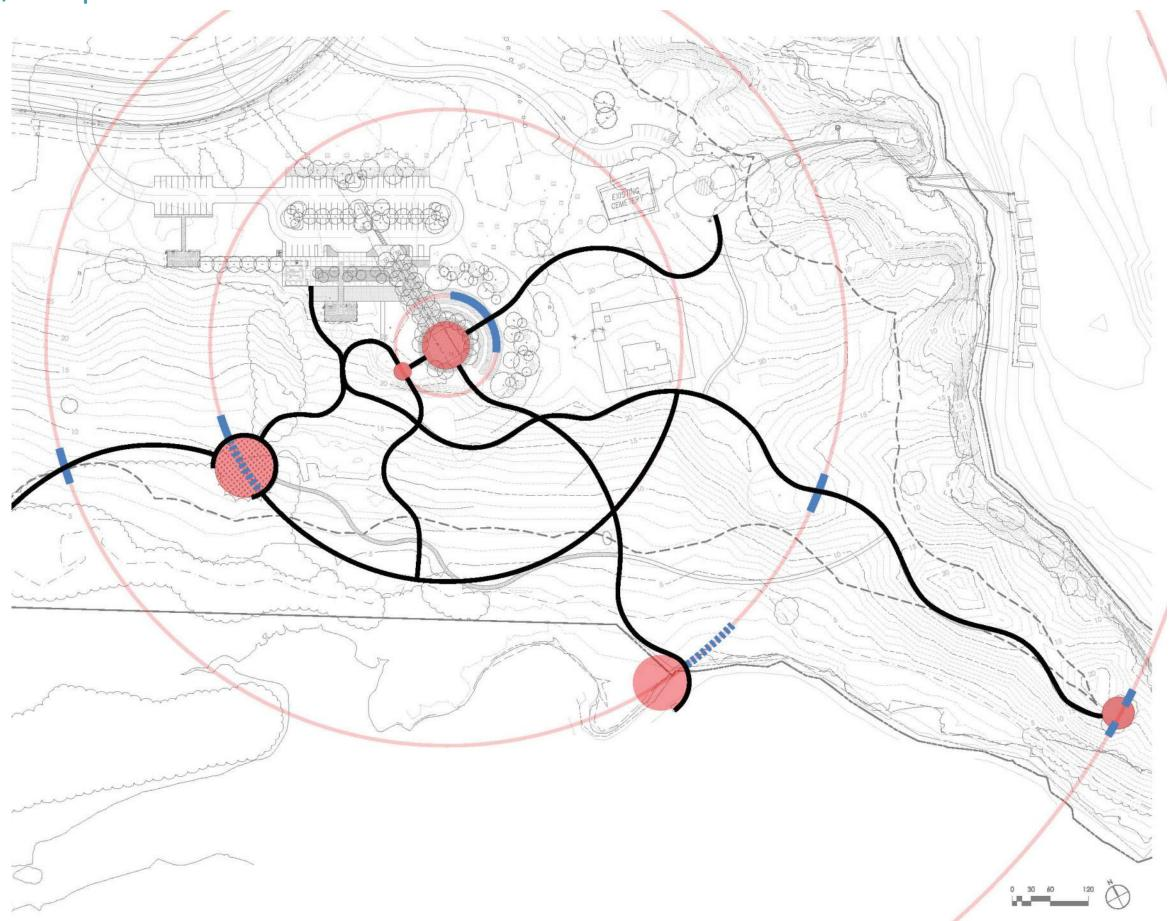
ALGONQUIAN TERMS:

Oysters Earth	Cauwaih Aspamu
Virginia	Tsenacomacoh
Seasons	[NAMES OF FIVE]
Sky	Arrokoth
River	Yocaanta
Village	Kaasun
Hill	Romuttun
Welcome	Wingapo
Beaver	Pohkevwh
Bear	Amonsoquath
Bird	Tshehip
Clouds	Mammaum
Deer	Uttapaantam
Fish	Nammais
Grass	Mehteqweins
Gust of wind	Tohtummocunnun
Island	Memnunnahqus



Nelson Byrd Woltz Landscape Architects

INTERPRETIVE Concept 2 Concentric Circles



Nelson Byrd Woltz Landscape Architects

INTERPRETIVE Concept 2 Landscape Interventions





Timberneck Farm | Design Development | November 2018

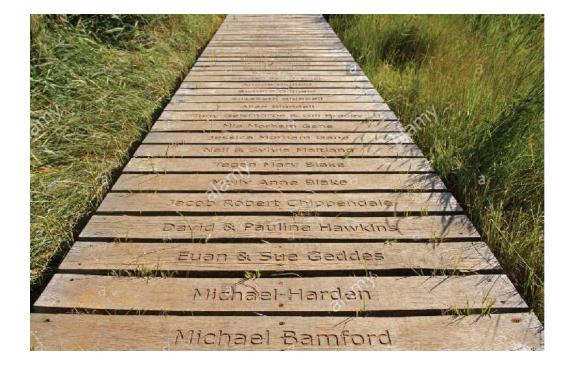



Nelson Byrd Woltz Landscape Architects

INTERPRETIVE Concept 2 Landscape Interventions












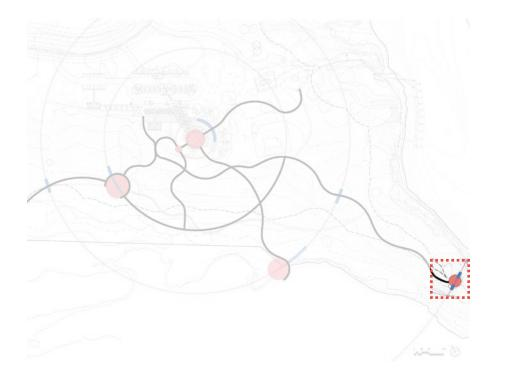
INTERPRETIVE | Concept 2 Landscape Interventions






Nelson Byrd Woltz Landscape Architects

INTERPRETIVE | Concept 2 Landscape Interventions







Nelson Byrd Woltz Landscape Architects

INTERPRETIVE THEMES

Overarching Theme: The Algonquian Landscape of Tsenacommacah

Sub-themes:

1. The Algonquian Landscape

- Site Orientation
- Contextualizing the Powhattan Federation Temporally/Physically
- Map of Virginia
- Conjuration diagram

2. History and Community

- 17,000 years of Native history in the Region
- Patawomeke origin story giants, deer, a great hare how this place came into being
- Changing Settlement and Subsistence Patterns

3. Managing a Dynamic Landscape

- Native transformation of landscape (clearing, burning, harvesting)
- Harvesting the Chesapeake in a sustainable way
- Climate history and changes to the Chesapeake estuary

4. Placemaking and Mobility

- Creation of riverine towns circa AD 1200
- Algonquian place names and a riverine frame of reference
- Annual cycle and seasonal movement across the landscape

5. Authority and Ceremony

- Powhatan chiefdom as a political, ceremonial, and economic entity
- Political landscape of powerful town with Weroances and others lacking
- Werowocomoco as a central seat of power
- Werowocomoco as a place of political power / religious authority

6. Colonialism and Persistence

- Early European arrivals in the Chesapeake, 1571 1607
- Three Powhatan/Anglo Wars
- History of Native land loss in Virginia separation from Native places
- Virginia Indian communities and reservations today
- Reassertion of Native sovereignty
- Native sovereignty in the modern era